URBAN AGE LONDON CONFERENCE NOVEMBER 2005



Integrating communities in East London


All rights are reserved by the presenter. www.urban-age.net



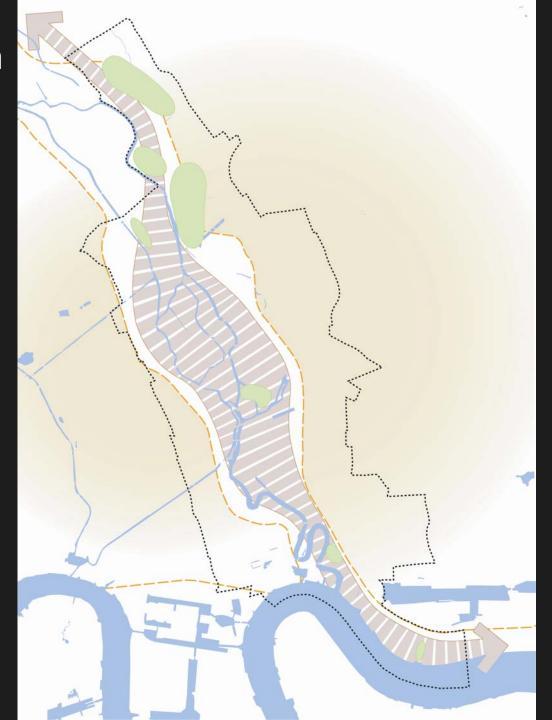
Olympic and Legacy masterplans



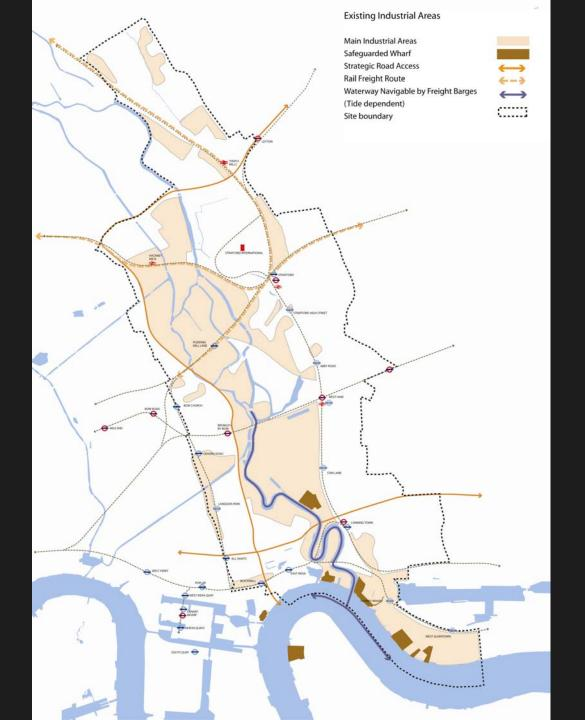
LLV Aerial View



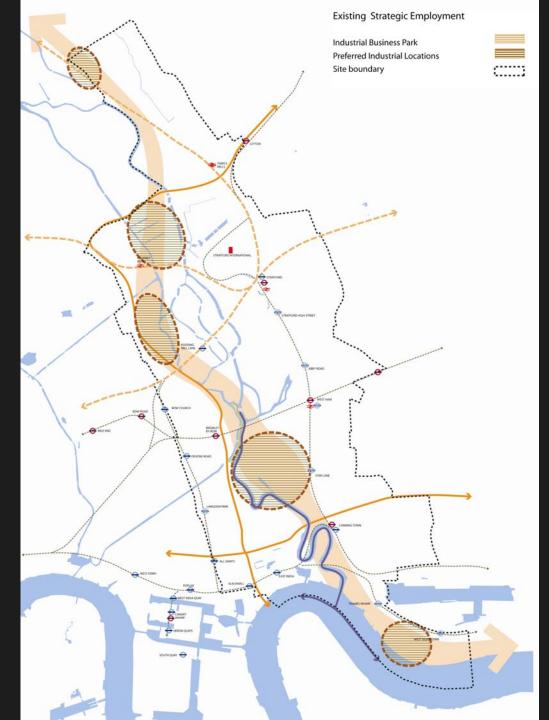
Current Condition



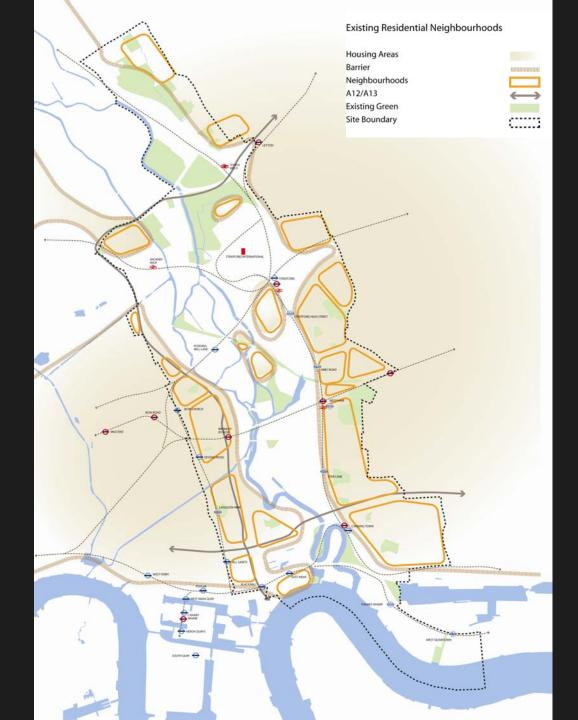
Existing Industry



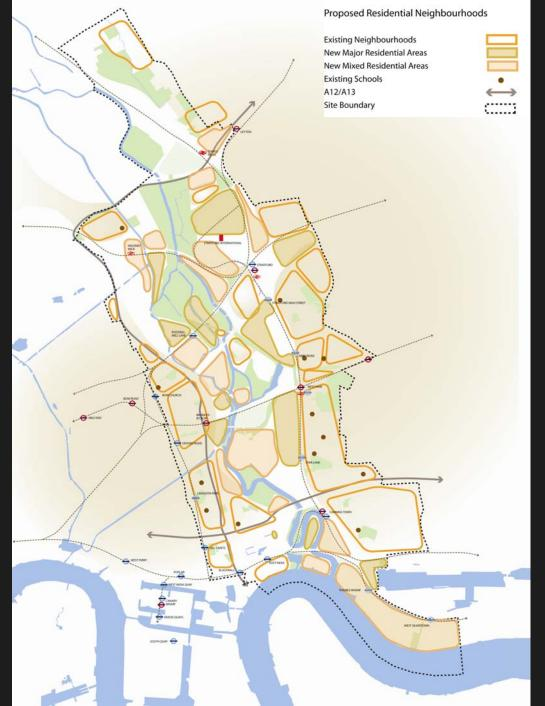
Industrial Strategy



Existing Housing



Proposed Housing



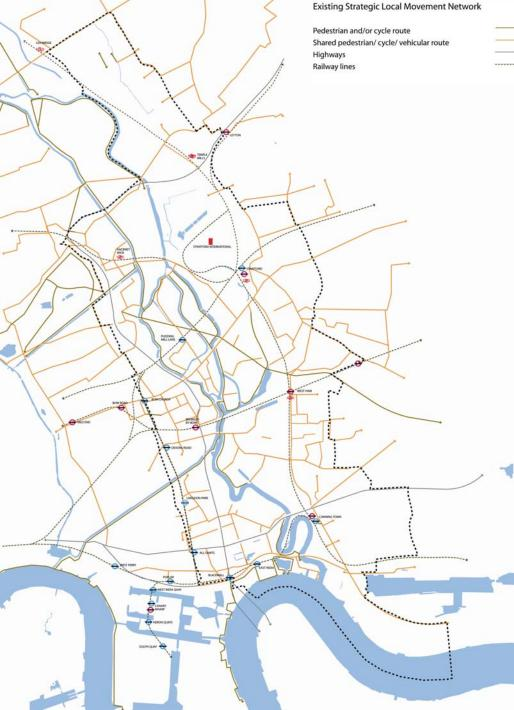
Proposed Housing

- 35,000 new housing units
- 50% affordable housing GLA target
- 45% family housing
- Delivery through:
 - New residential areas
 - Mixed use development
 - Intensification of existing areas
- Balancing housing need with social infrastructure, open space, and employment

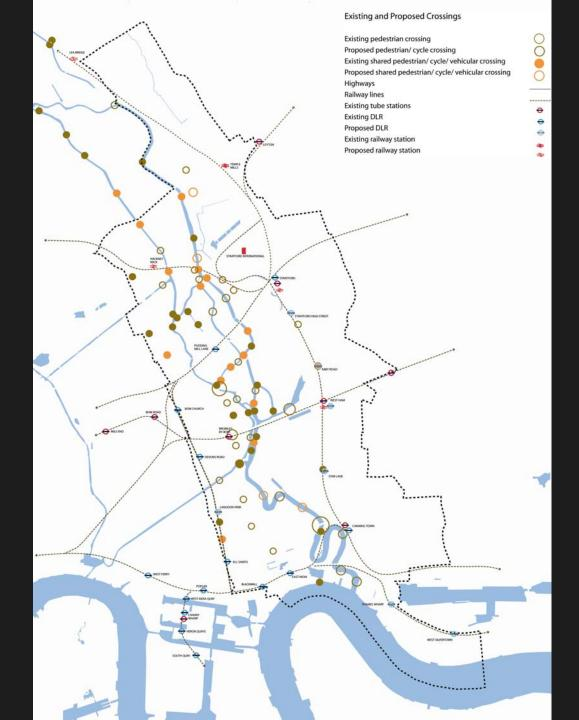
Future Urban <u>Struc</u>ture



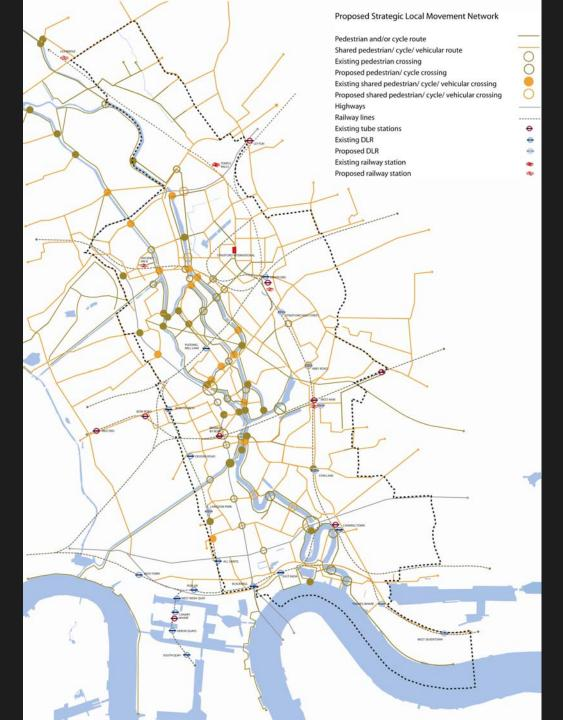
Existing Movement Network



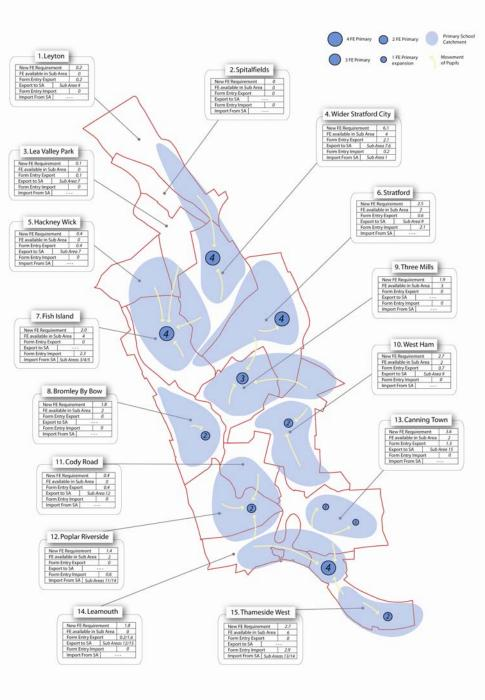
New Crossings



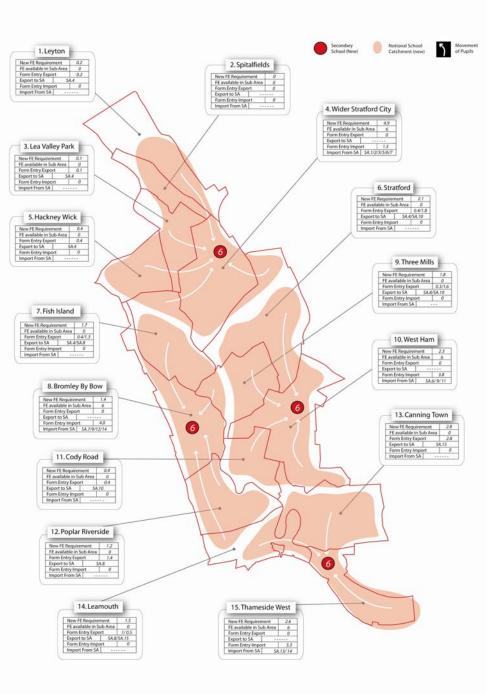
Future Movement Networks



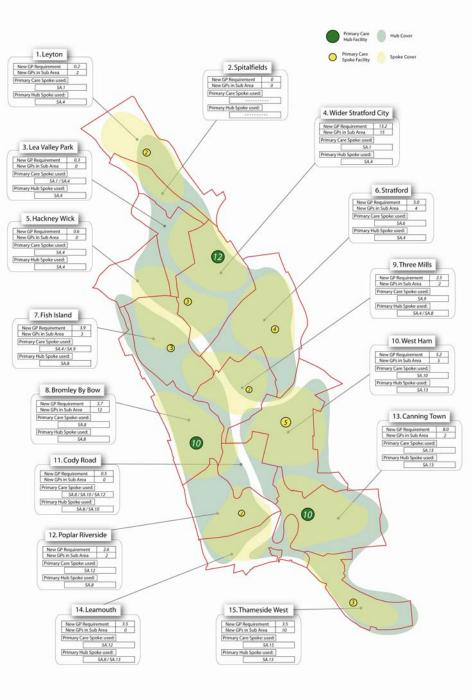
Distribution of Primary Schools



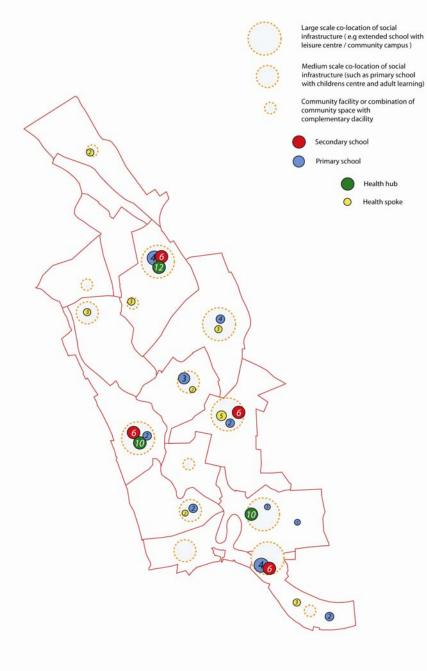
Distribution of Secondary Schools



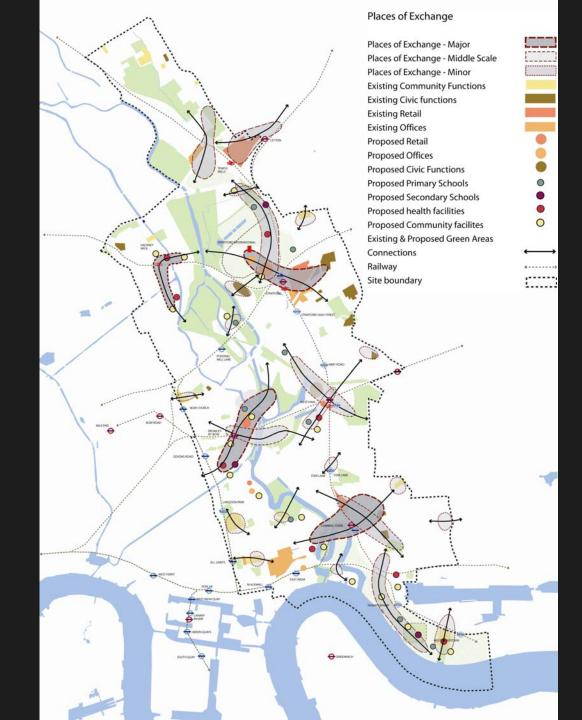
Distribution of Health Facilities



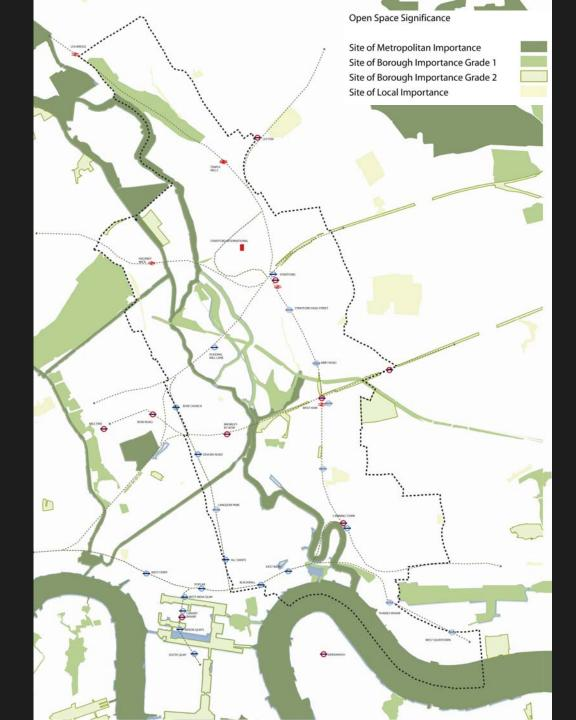
Social Infrastructure Clusters



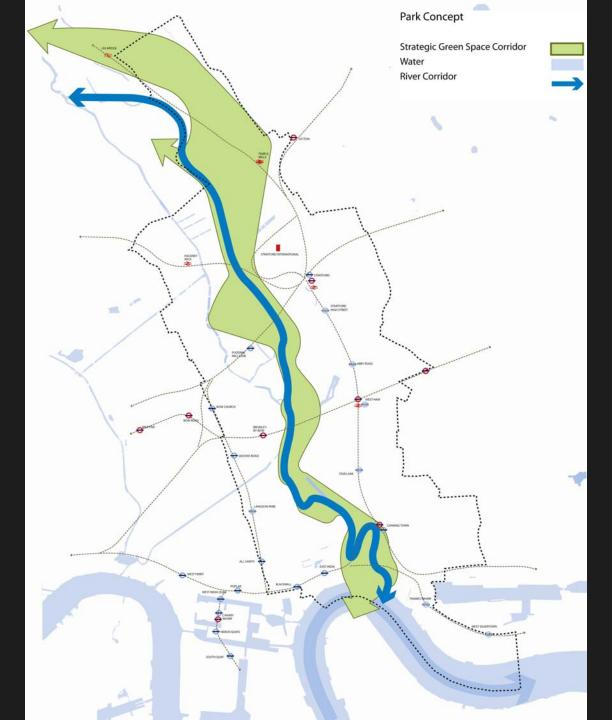
'Places of Exchange'



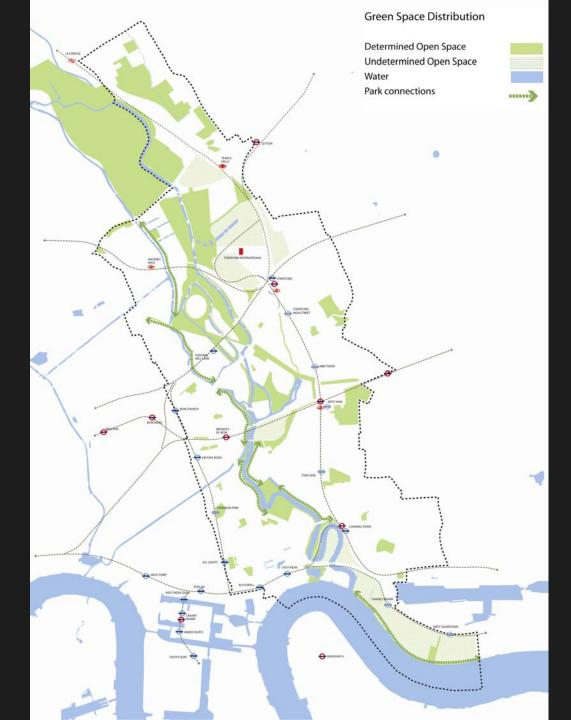
Existing Open Space



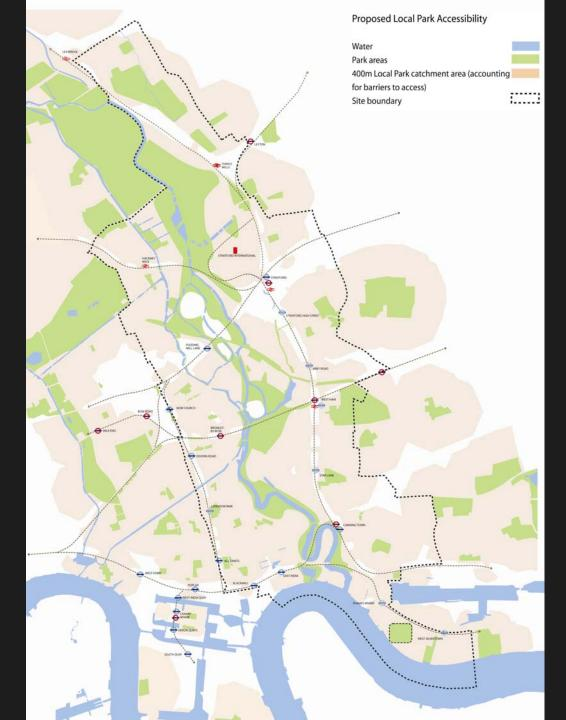
Park Vision



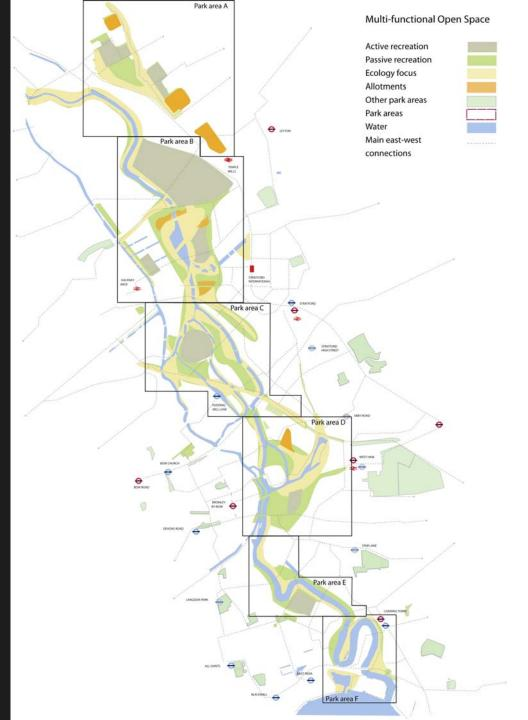
Open Space Distribution



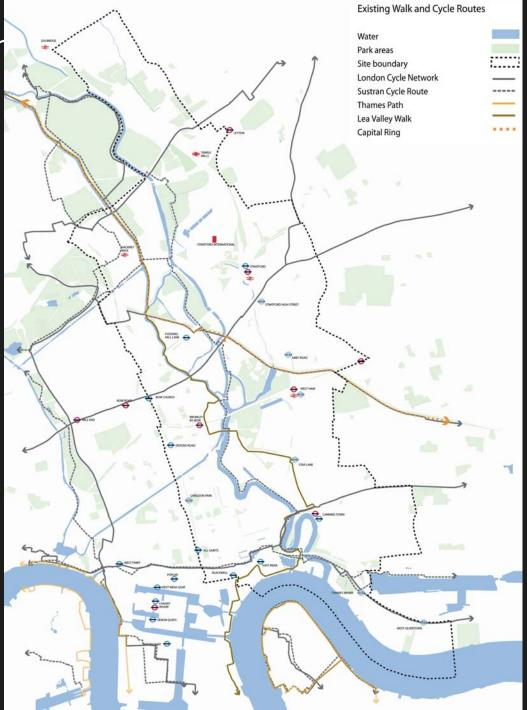
Catchments & Accessibility



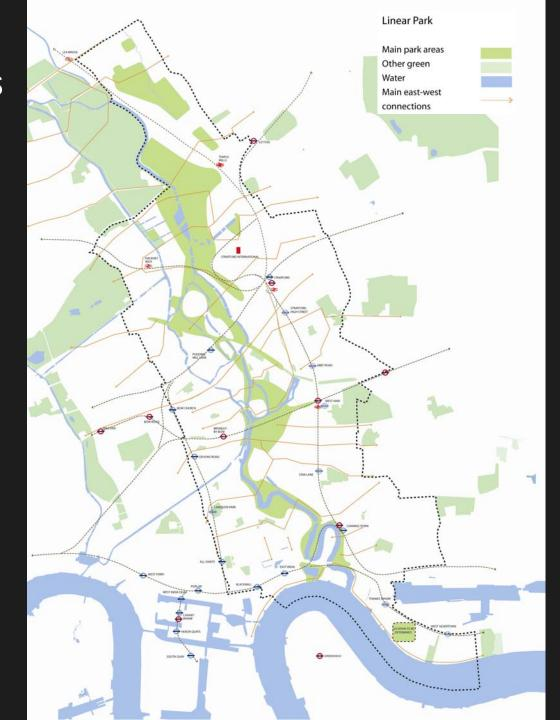
Multi-Functional Open Space



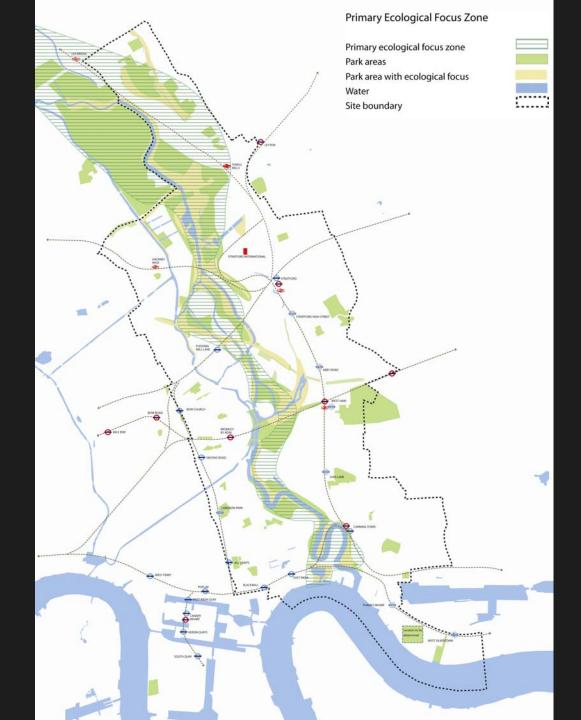
Existing Connectior



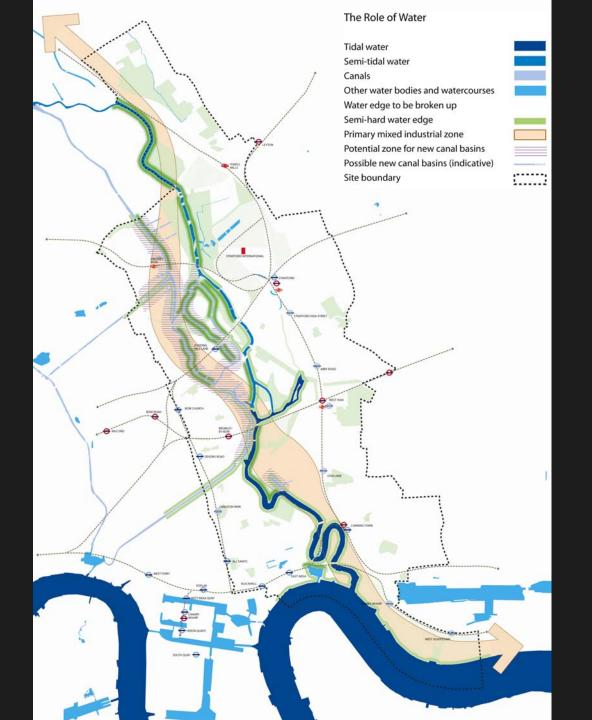
Linear Park & New Connections



Ecological Focus



Integration of Water



Ecology

